TII Road Safety Engineering and Audit Conference

N25 CARROLL'S CROSS

RURAL TRAFFIC CALMING SCHEME

Branko Erak, Executive Engineer
Waterford City & County Council









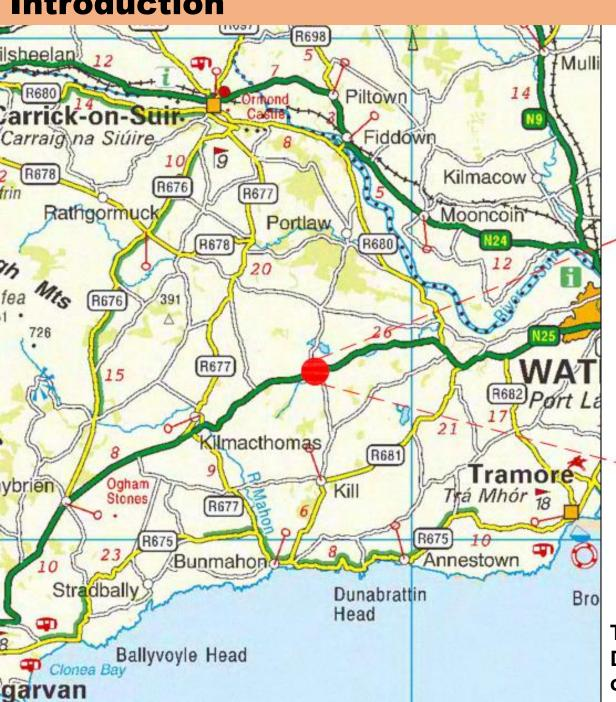
Agenda

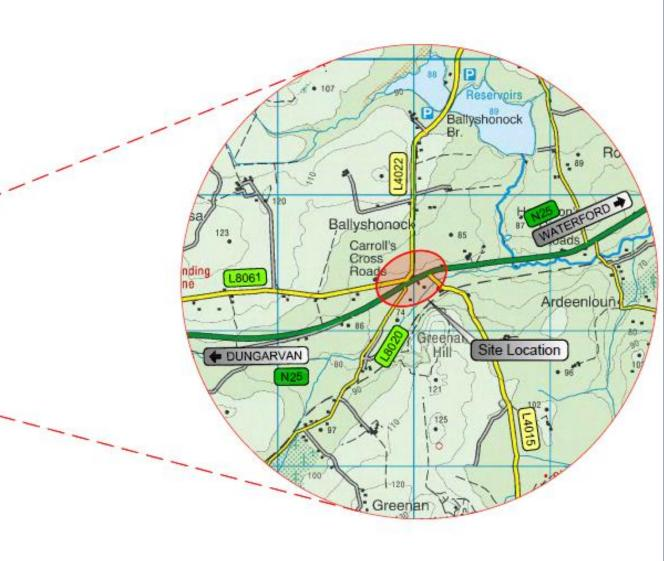


- INTRODUCTION
- SCHEME TIMELINE
- DESIGN
- TRAFFIC SPEED SURVEY Before/After
- · CYCLISTS
- LESSONS LEARNED
- PHOTOGRAPHS Before/After

Introduction



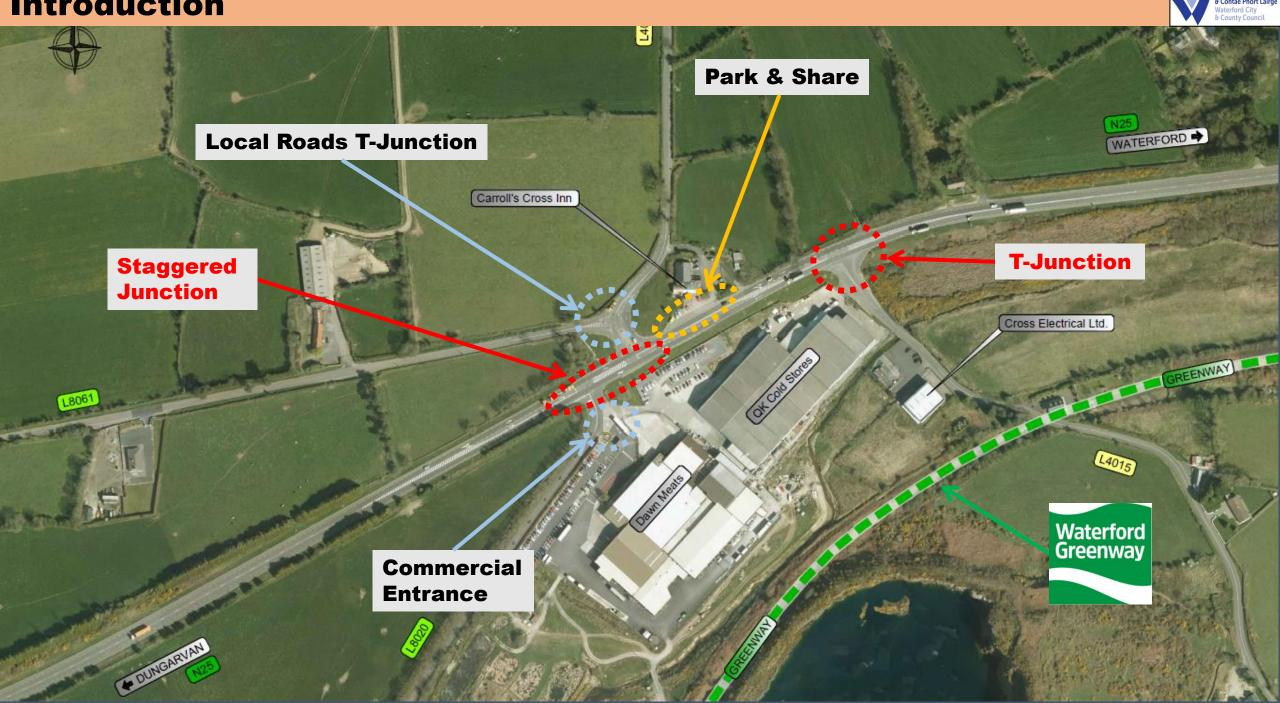




The site is located approximately 27km east of **Dungarvan town and approximately 19km west** of Waterford City

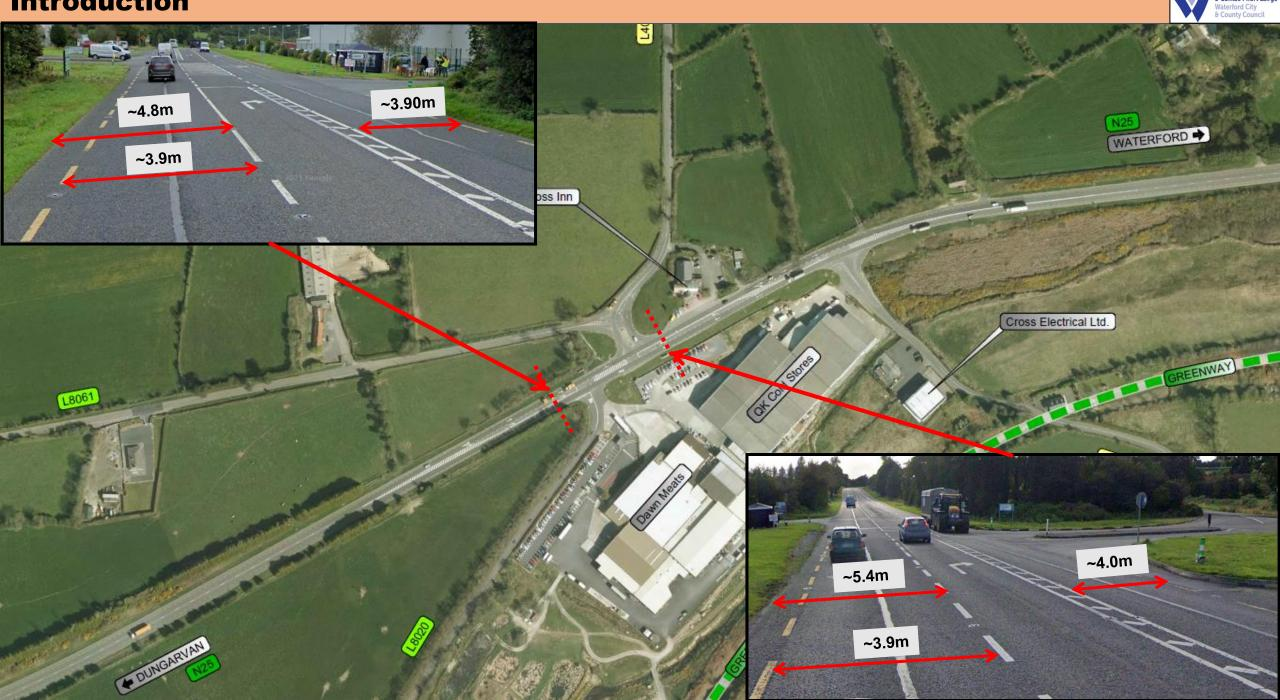
Introduction





Introduction





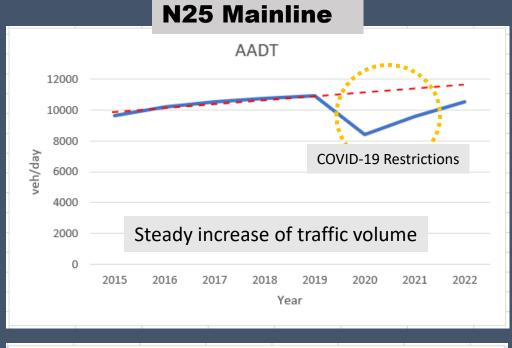
Introduction: Unsafe Driving Practices

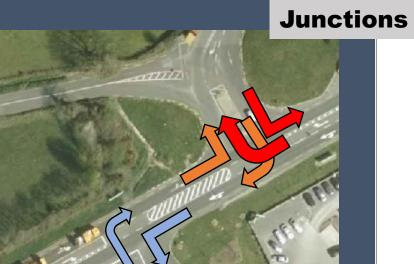


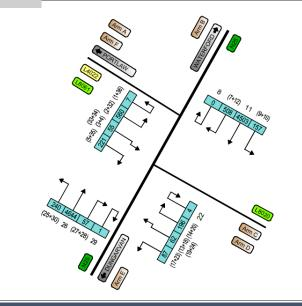


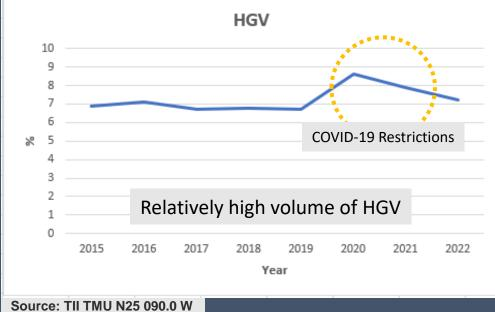
Introduction: AADT & JTC



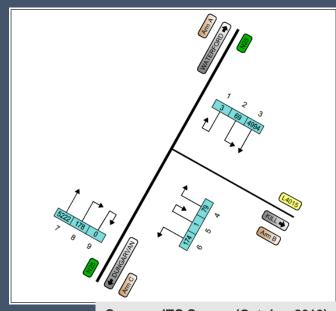








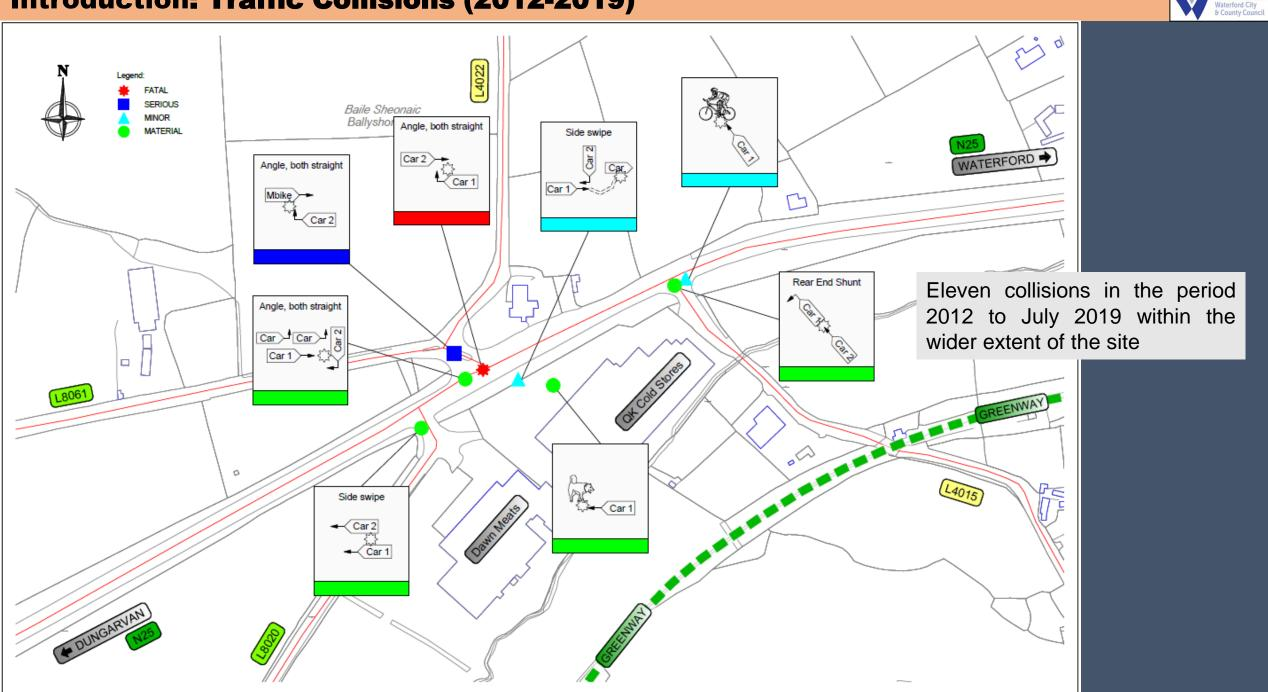




Source: JTC Survey (October 2019)

Introduction: Traffic Collisions (2012-2019)



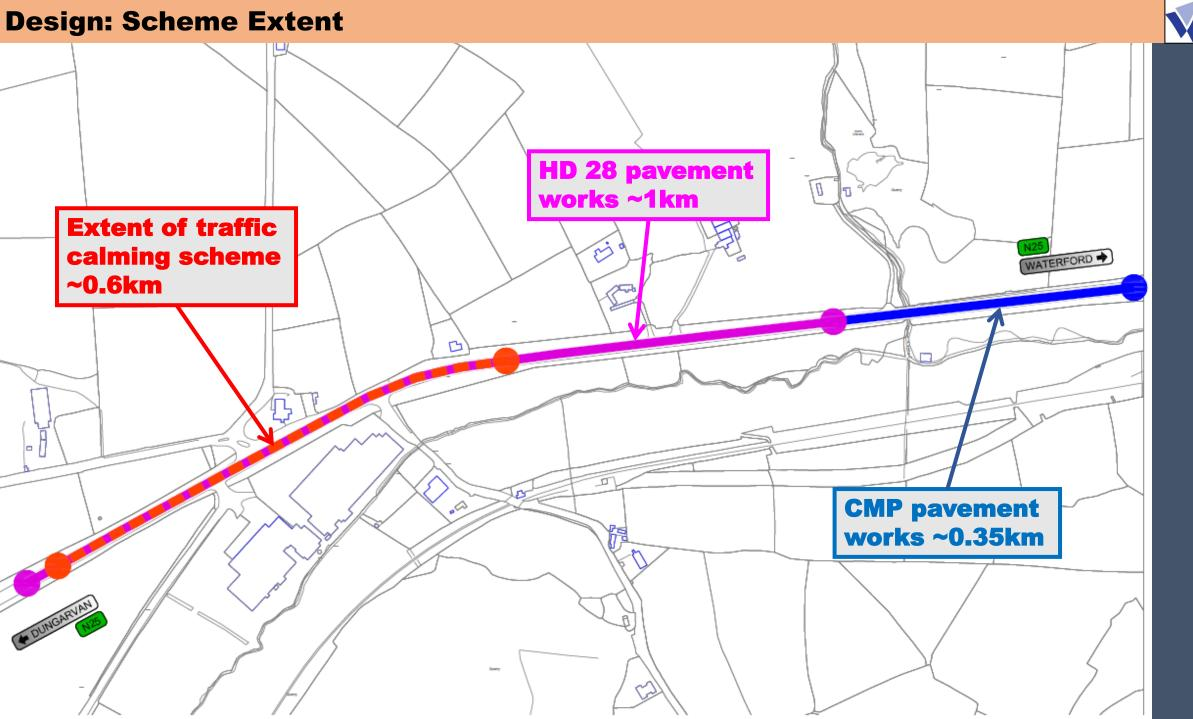


Scheme Timeline



Activity	Date
Scheme initiation and F&O Report Development	Q4 2019/Q1 2020
Gateway Approval 1	Q2 2020
Topographical Survey & Preliminary Design	Q2/Q3 2020
Approval of PDR	Q4 2020
Section 38	Q4 2020/Q1 2021
CCTV Survey, SI & Detailed Design	Q2/Q3 2021
Procurement	Q3/Q4 2021
Gateway Approval 2	Q4 2021
Construction	Q1/Q2/Q3 2022 (February 2022 – July 2022)

WCCC/TII Safety/Network Operations and the Tramore House design team made a significant effort to deliver the scheme in a short timeframe.

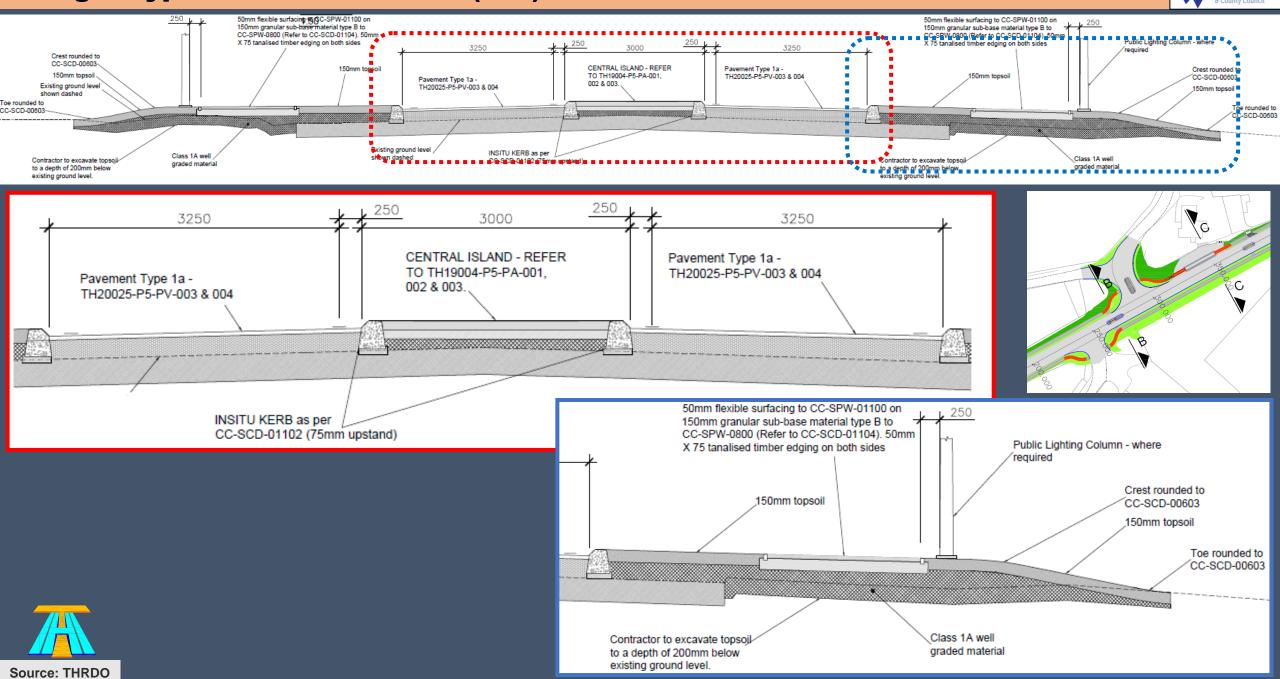




Design: Proposed Layout Objectives: To reduce vehicular speed and improve the facilities for the vulnerable road users To create a safer environment along the existing section of N25 on approach to and through the junctions Scheme Start Staff Car Park Source: THRDO

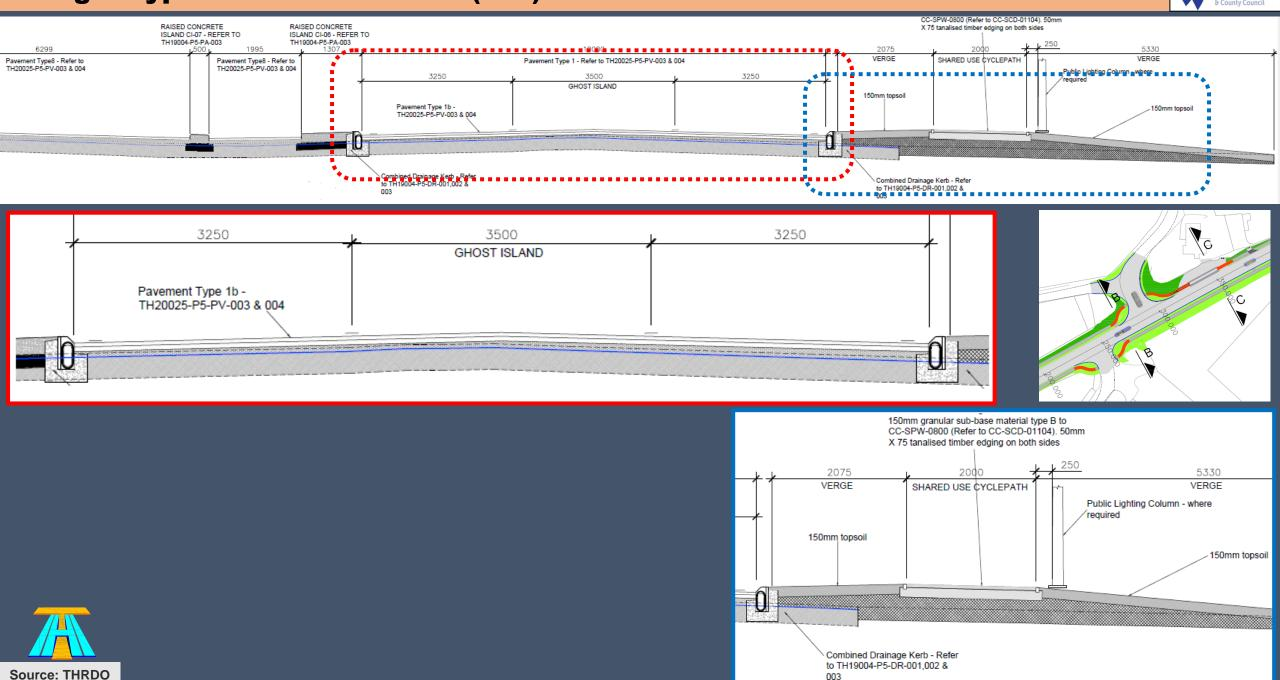
Design: Typical Cross Sections (B-B)





Design: Typical Cross Sections (C-C)

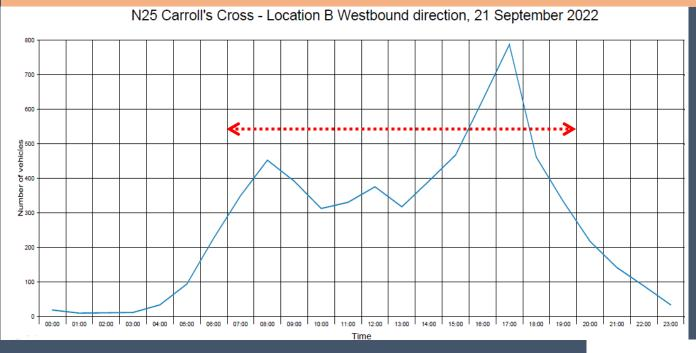


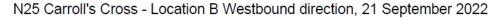


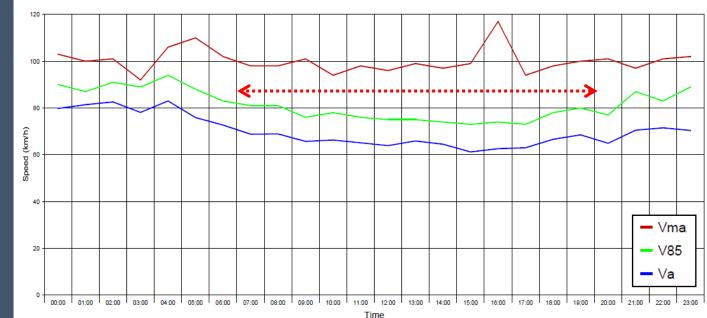
Traffic Speed Survey - Example of Recorded Data (14 days in September 2022) N25 Carroll's Cross - Location B Westbound direction, September 2022 N25 Carroll's Cross - Location B Westbound direction, September 2022 Vma N25 Carroll's Cross - Location B Westbound direction, September 2022 N25 Carroll's Cross - Location B Westbound direction, September 2022 weekdays weekdays Source: Sierzega SR4 Traffic Detection Device

Traffic Speed Survey – Example of Recorded Data (21st September 2022)



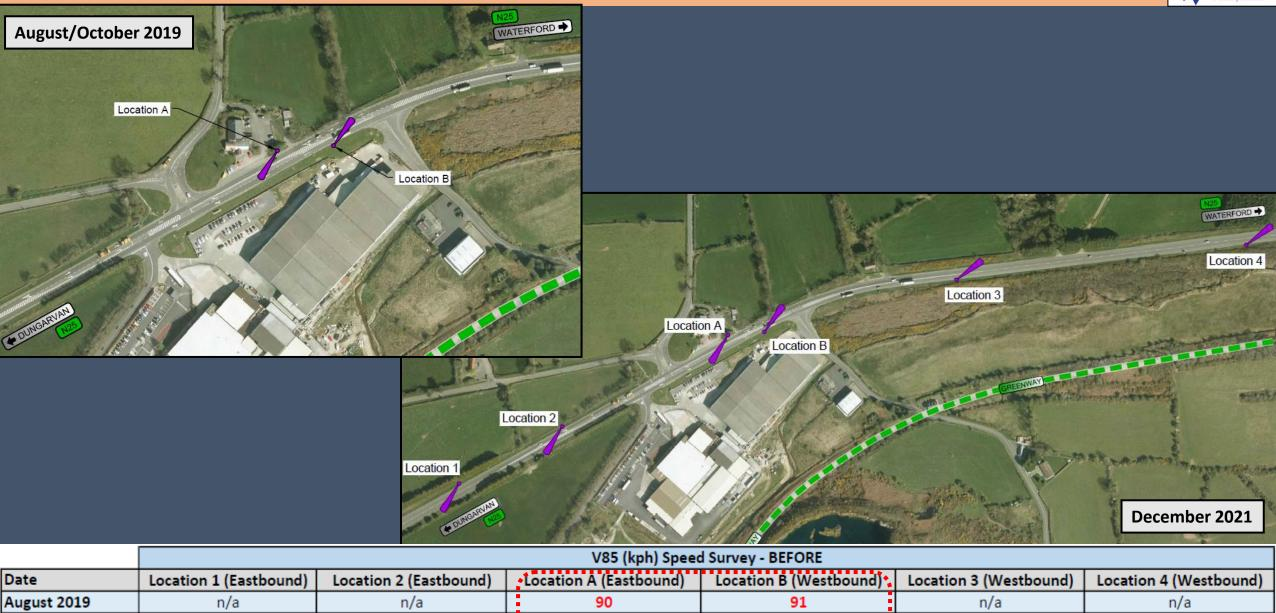






Traffic Speed Survey - BEFORE





Date	Location 1 (Eastbound)	Location 2 (Eastbound)	Location A (Eastbound)	Location B (Westbound)	Location 3 (Westbound)	Location 4 (Westbound)
August 2019	n/a	n/a	90	91	n/a	n/a
October 2019	n/a	n/a	92	85	n/a	n/a
December 2021	93	90	91	86	95	98
Average V85 (kph)	93	90	91	87	95	98

Traffic Speed Survey - AFTER





Date	Location 1 (Eastbound)	Location 2 (Eastbound)	Location A (Eastbound)	Location B (Westbound)	Location 3 (Westbound)	Location 4 (Westbound)
July 2022	95	88	76	78	83	94
August 2022	96	89	79	77	84	93
September 2022	101	87	78	78	86	93
October 2022	103	88	81	80	87	93
November 2022	102	87	81	79	86	92
December 2022	99	83	77	77	83	88
January 2023	103	88	78	78	86	92
March 2023	104	89	80	82	85	93
April 2023	105	89	81	79	86	93
Average V85 (kph)	101	88	79	79	85	92

Traffic Speed Survey - Comparison





	,		V85 (kph) Speed S	,,,,,,,,,,,,,,,,,,,,,,,,,,,,,,,,,,,,,,,		
	Location 1 (Eastbound)	Location 2 (Eastbound)	Location A (Eastbound)	Location B (Westbound)	Location 3 (Westbound)	Location 4 (Westbound)
BEFORE	93	90	91	87	95	98
AFTER	101	88	79	79	85	92
Reduction (%)	n/a	3	13	10	10	6

Cyclists

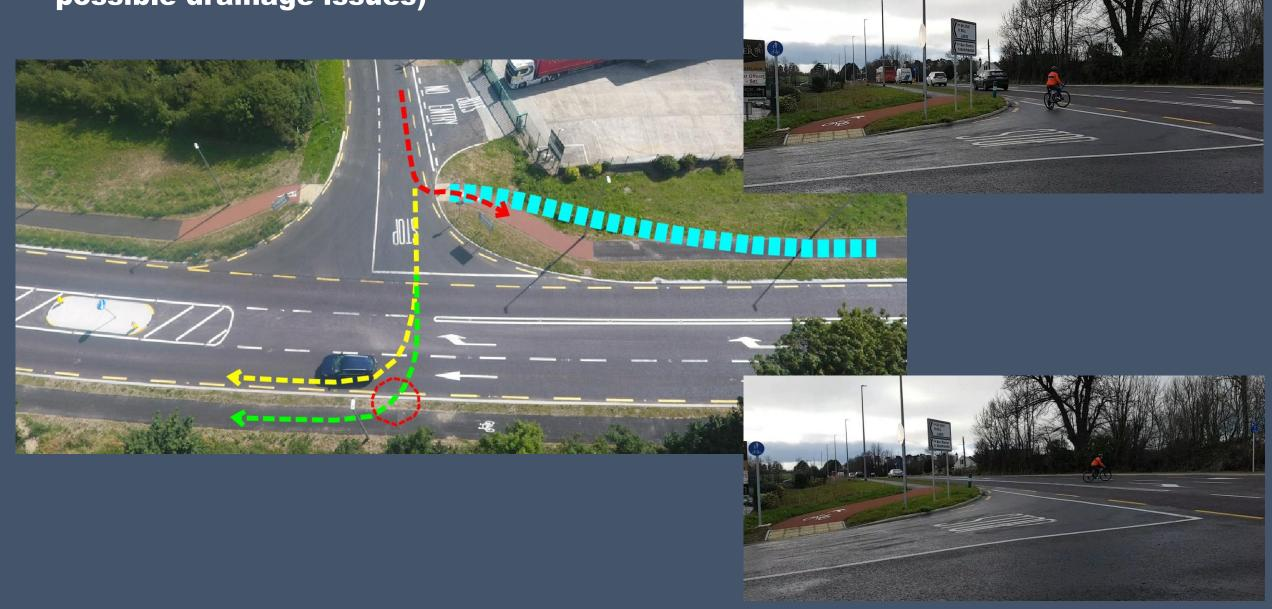









Offroad cycle facility vertical alignment (to avoid steep sections and possible drainage issues)






Tie-in and transitions of cycle facility to hardsholuder












- Position of street furniture adjacent to cycle facility
- Maximise separation between cycle facility and carriageway
- Good planning for traffic survey locations before/after (to gain best possible comparison of results)
- Additional space for cyclists to turn to cross central islands





Maintenance requirements
































N25 Carroll's Cross – UAV Survey - Before/After







N25 Carroll's Cross – UAV Survey - Before/After









N25 Carroll's Cross – UAV Survey - Before/After





N25 Carroll's Cross









N25 Carroll's Cross









TII Road Safety Engineering and Audit Conference

THANK YOU

Branko Erak berak@waterfordcouncil.ie

