# **Road Safety Inspections**

**TII Conference September 2019** 

**John Carton** 



## **Road Safety Inspections**

### Why do we do undertake RSI's?

- The EU Directive on Road Infrastructure Safety Management (EU RISM Directive 2008/96/EC) requires periodic safety inspections to be completed by the competent entity on the trans-European road network (TERN).
- The EU RISM Directive was transposed into Irish Law by the European Communities (Road Infrastructure Safety Management) Regulations 2011 S.I 472 of 2011.
- Road Safety Inspections (RSI) are a new safety procedure that was introduced by TII to comply with the above legislation.






### **Road Safety Inspections**

### What are Road Safety Inspection's (RSI)?

- The primary purpose of RSI's are to identify issues along the road network that relate to road safety.
- RSI is a proactive approach to improving the safety of the existing national road network.
- The RSI requirements are described in AM-STY-06044 .
- The process applies to all National Roads.
- The RSI process is further described in AM-STY-06043.





AM-STY-06044 December 2017



## **The Inspection Process**



- RSI Teams are appointed from the TII framework for RSI's and inspect on a route by route basis..
  - The inspection teams drive and video the route, plus 200m up each side road, in each direction during the hours of daylight and darkness and identify any potential safety issues.
  - The issues are given an individual ID number, feasibility stage solutions and cost estimates are developed and the issues are prioritised from 1 to 8, with 1 being the top priority.
- The information is then compiled into a draft feasibility report for submission to TII by the RSI team.
- The draft reports are reviewed by the RSET and comments are given to the Inspection teams.
- The feasibility reports are then finalised and formally issued to TII.
- The RSI issues are then divided by county into TII "Internal" Items and 'Local Authority "External" Items.



## Implementation of RSI External Issues.



- The RSI is divided into four regions nationally.
- Each region has a dedicated Road Safety Inspection Engineer. (RSIE)
- Each RSIE presents the RSI information to the relevant LA's (Local Authorities), who then review and commence developing and implementing interventions.
- Any questions on the RSI process can be directed to the relevant RSIE.



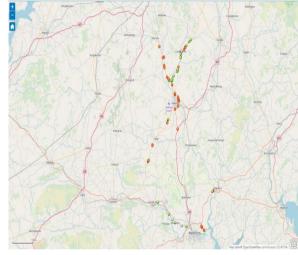
## Implementation of RSI External Issues.

- The RSIE presents the RSI information to the LA.
- Data is available through the an ArcGIS Portal, spreadsheet format (Appendix A) and the RSI feasibility Report document pdf.
- The LA reviews the RSI data and adds comments and cost estimates/forecast spend to the Appendix A spreadsheet. The focus should be on Priority 1-5 issues initially.
- The RSIE reviews the LA comments and agrees an annual allocation amount. An single annual cumulative allocation is preferred, however the funding allocation may be topped up depending on progress.
- The LA manage the implementation of the RSI solution including submission of feasibility reports, Road safety Audit (RSA)\*, Preliminary Design Report (PDR)\* and procurement for each RSI issue. The documentation and level of detail required will depend on the issue being addressed. \*if required
- Each LA is free to develop solutions in house or to utilise a consultant from the Road Safety Framework.
- The RSIE reports quarterly to TII on progress and this is fed into by the LA.



### Presentation of RSI Data.

#### TIT RSI County Kilkenny



oute:	N78																					
azard ID:	N78KK_019.7_19.00 00000000_6196062f	No Martin		265 2.5	1210 -12104	1991, 1993, 1, 2000 1991, 2000 (1	1 NTERLA	cars had	-	land justice with	Neves program with a last where git to reach may writed palants, for darked parties		к.		landige suggers. The of stabill certification was predicted by the or with 15 Tar- most and of excelling wald. Also refer to the certification and the initial energy present is contain	and dis Reports	34930	-62%		<.87.8	-	•
bipix Tag ID:	25056		-								legent, Rak of Newl an opficient Serboren sitte moning until (m. Lereng o and air of procises											
ainline/Sideroad: titude:	5 52.84077	State State State			-	NAME AND A		tion of large		147-017-1	Addition of the Addition of the Addition				tardar pares. The of staff periodes was poster to for a set 475 of		0.000			6.87.8		
ngitude:	-7.138907	all and the second second				3000,11000627	Later ( per			interests into	for automisin by set a gifter ass fail of all-somper others for to coming the US with			1	nach and of weeking well. Her refer to Sector 20.415-201, and Tell & 20182 and the present & 20182							
Date:	29.10.15	The second secon									agreeing white or \$78.											
view Date:	08/09/2017			permit surra		Service and a parameter	1 STRIM, Lo Life# yes			Table detains	diability price websited to anoth April rambers to in by and in gritter area. Rok of allo or impact cellulars	*	10		tendiget appense. These of palatite analyzers in two particles for the in- with NCH an analy- And of executing well, Halo helps to Select SH ACH SHOL and TAG, 40 (2010) 2011, July S, 2010,		04.1070-001	114		K.MT M	-	
blem Category:	Sight_distance	191017									And is account of the first with approaching with the WYR											
roblem Description: isibility splay to north partly restricted by N78 alignment. Risk of side-on impact collisions due to		=	100 111		NACHED AND	1 1/114.14		a comp	Red to bag	Mide/Mail.park nations in the J setter one set wey label. But if				hadige agains. This of staff and states are product to be a well NVL of and and of weating and they who to the NVL WHOM are found at the		-	114	100.0	CARAN	-		
ccessing the N78 with approaching vehicles on N78.						1000				an loning and only sold. Have be booking and others with and be to let of width information.				and and enough and the real of party in the last of high and the second s	(Section articles)							
				7942 12.00	HU 1000	1990, 1073, 34 (1990) 1990, 1073, 34 (1990)	1. 10110.10	tion of Facel	lane	land .	Agrice for a self-or U.S.D. Rol of two and cellularity for case	*	¥.		namer parties with a protect in 476 KK.	Mar Agreent	9.476-04	140	-		-	1
Severity	Likelihood	Risk									enoughouting left survivelan, ref enhalter, and also rais of head or collisions follower vehicles on 1.000											
M	U	L			111 11100	(c/max, 210 7, 20,00000)		Char a 3400.	Adams	Sept. Actors	Asiatis give to carts parts	*			which is also membrated on protocol and and import		No. Film	110	-	6.874	-	
Link to Ubipix: https://nra.ubipix.com/playvideo.php?id=ryhWAAdglab&tag=1790&tst=3&tsi=25056					an inn	1000 part			allower out	entrited in UK signment, Kell of tale on ingest collision. And it according the KIT with approaching antertic on KITs				tar oliga and inter-organization to provide visibility galay of 21 km is sold. Reactions,	and also hopered							
	1		-	25N2 12.84		NULLER AND A	1 1016106,07	aanaa Tigrii aij	al conta	Tage proving for parts	l log ogr at in oat midte form rendust skriptus. Nak of	*	Ψ.		heles to bit M76-000 for programed Backmany Segregat. Also ratio to 1622-01 12880 & 29204	lever.	3.470.001	128	100.00	1,57.00	-	1
oad Solution:	Minor Alignment - Lane	stake Required									Antheotoguector darte 163 if este information antella el aleves espact all'articles en 10%											
Feasibility Stage Solution: Subject to site investigation - verge widening, reduce the level and slope of the verge and clear			109 1.8	-	001000000000000000000000000000000000000	1 11111.10		and the second	laped profes	they write untigency with only				anaa jurim wills a ja gard is 45 m.	New Squares	947554	140	-	2.41.0	-	ł	
etation to provide	e visibility splay of 215m i	n both directions.				ant room	1.78775 pe			-	Rip of new and collision for any transfig-balling left turn indexest which is not also take of band on collision between which is as i					Savidate Required						
				pin us		NAMES AND A DESIGNATION OF STREET, STR	1 1/9 18, 14 1/9/73.34	the a basi	lase	and .	Names compose with a UNITS a separation with NV, NA of your and collearn for size	*	×		enterpreter with a protect \$14% dat	New Algorith Landsen Regimed	34/649	141	-	2.458	-	
tch Reference:	No Files										noriginating this or interest which collapse to a logal or adjusts branch which or A											
idual Risk:	Zero			DOL UM	an Your	NNLIDA JIDING	1 10144.14	ctura light,	tera .	Sager deliance Franklingsate	Adolfy give = holt directors included in Inscriming and XM	*	- W		fortige invento well, balance the concrite well will a low concrite well	Mar Lipsan	Ay File.	800		1.00	in the second	
ority Ranking:	6									bauntary firms	Automatic algorism. Note of ode-on- regard, softwares due to accessing the AVB with supercarting vehicles on				ark name railings that provide good with hy, and a to 423/24037.							
											1478.											

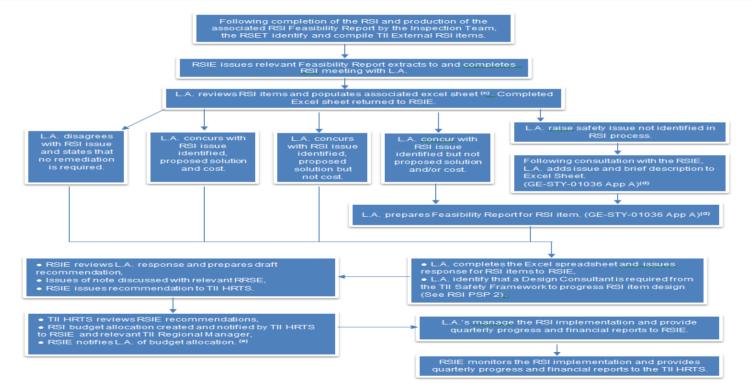
ArcGIS

### Feasibility Report PDF

### Excel Spreadsheet (Appendix A)



### **RSI Delivery Process Flowchart**





## **Opportunities and Challenges**

- The RSI process is cyclical and the programme of re-inspection of the National routes will extend from 2020 to 2023. New Feasibility Reports for some routes being available Jan 2021. The process and associated funding will therefore be on-going.
- The process works best if there is a single person to manage the RSI implementation within the Local Authority.
- The Local Authority has the opportunity to add issues to their RSI list or to elevate Priority 6 8 issues. This must be
  agreed with the RSIE.
- The scale of the RSI works (100's of issues) can be daunting, however the process should be considered over the long term. Establish realistic works programme and allocation request to reflect available resources.
- LA resourcing can and does present a challenge. Local Authorities should consider the dedication of resources to the RSI process or the utilisation of specialist consultants from the Safety Framework.
- In house resources can be costed to the RSI process. These should be included in the cost estimates where necessary.
- Consideration should be given to incorporating RSI issues into the scope of upcoming Pavement Schemes, Minor Projects, Safety Schemes etc.
- The upcoming Road Safety Improvement Scheme Standard will clarify the requirements for the production of reports for the advancement of RSI items



### Examples



Before

RSI 35345, Priority 3; N25 Co. Waterford. Removal of a road side hazard (Rocks).







Before

RSI 45520, Priority 8. N52 Co. Offaly. Removal of a road side hazard, low level fence with a horizontal rail. Identified as a hazard by the RSI and the fence retro fit programme.





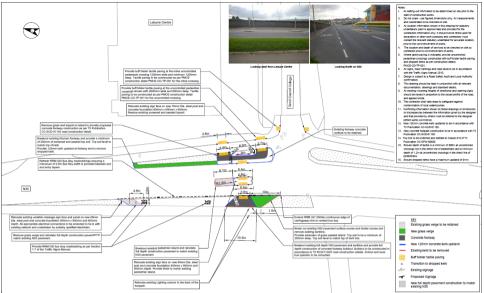


RSI 19596, Priority 2; N81 Tullow, Co. Carlow. The RSI identified drainage issues where standing water could lead to a loss of control.

The issue is being addressed as part of the Tullow PARR scheme, with agreement of KNRO, CCC & TII.







**Existing Arrangement** 

### Design

RSI 7548, Priority 5; N30 Good Counsel School, New Ross, Co. Wexford. Upgrade to the uncontrolled crossing, the scope expanded to include modifications to the bus bay, street lighting and installation of VAS signage.



# END Thank You

**TII Conference September 2019** 

**John Carton** 

