NATIONAL ROADS AND GREENWAYS CONFERENCE 2023

Thursday 28th and Friday 29th September 2023













Session 6: Decarbonisation Benchmarking: Carbon Assessment of the

Macroom Bypass

Lauren Harrington, AECOM, & **Cathal Tuohy, Cork County Council**













N22 Carbon Benchmarking

September 2023

N22 Site Team









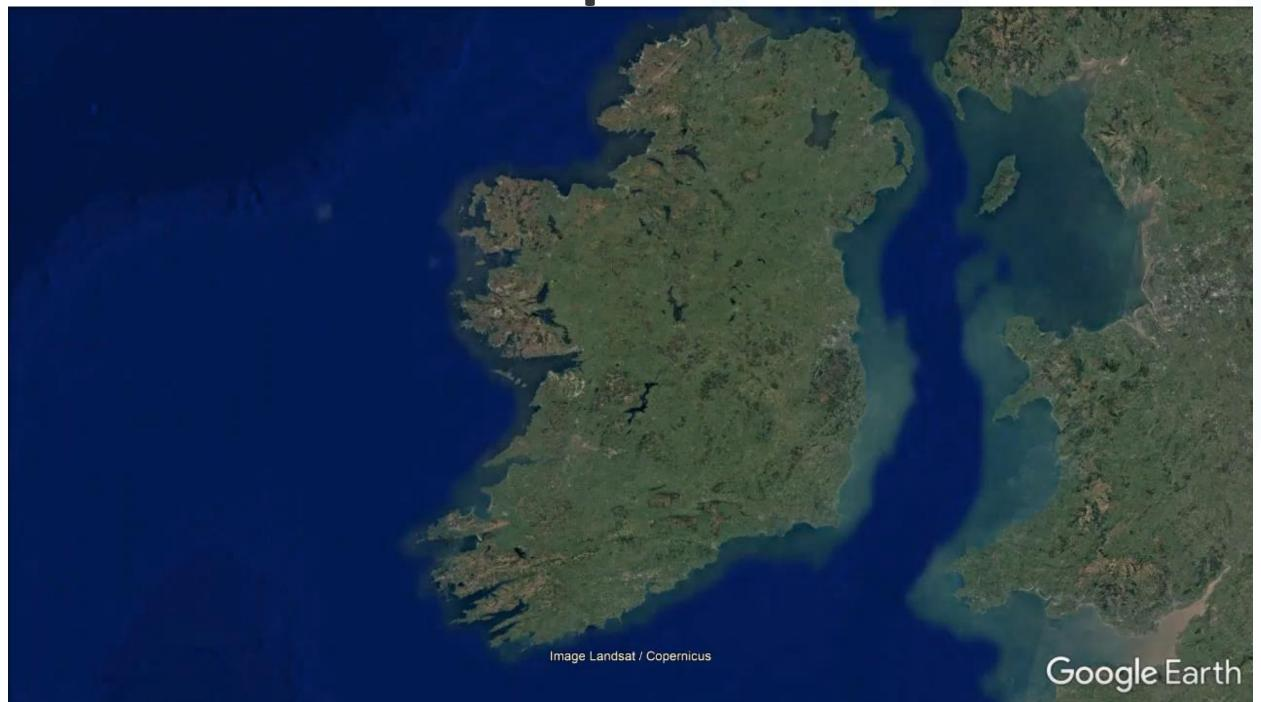








N22 Baile Bhuirne to Macroom Road Development





An Roinn Iompair Department of Transport



Mott M Macdonald





The N22 Scheme - Roadworks



- 8km of Regional and Local Roads.
- Four junctions (three grade separated
 - and one at grade).
- ▶ 190ha of land (Final Kerry Slug Habitat is 19ha of overall).
- Key Earthworks Statistics:
 - - ▶ 1.2 million m³ of rock with 600,000m³ Blasted.
 - ▶ Cut 01 32m Deep with 500,000m3 of Rock.





22km of Type 2 Dual Carriageway (2+2 road).

Cut - 2.9 million m³ & Fill - 2.42 million m³.

The N22 Scheme - Structures







- 110 x Structures including:
 - 4 x Riverbridges / 12 x Underbridges / 5 x Overbridges
 - 53 x Culverts / 21 x Accommodation Underpasses /
 - 13 x Retaining Walls
- ► Key Structures Information:
 - S26 Laney Riverbridge Constructed with 49.9m long
 - 155tn beams, which were longest ever used in Ireland & UK.
 - Concrete Bridge Beams on the N22 Baile Bhuirne to Macroom Road Development YouTube
 - ▶ S03 Bohill Riverbridge 120m Steel Bridge, with 2 Spans
 - and push launched into final position from assembly site.



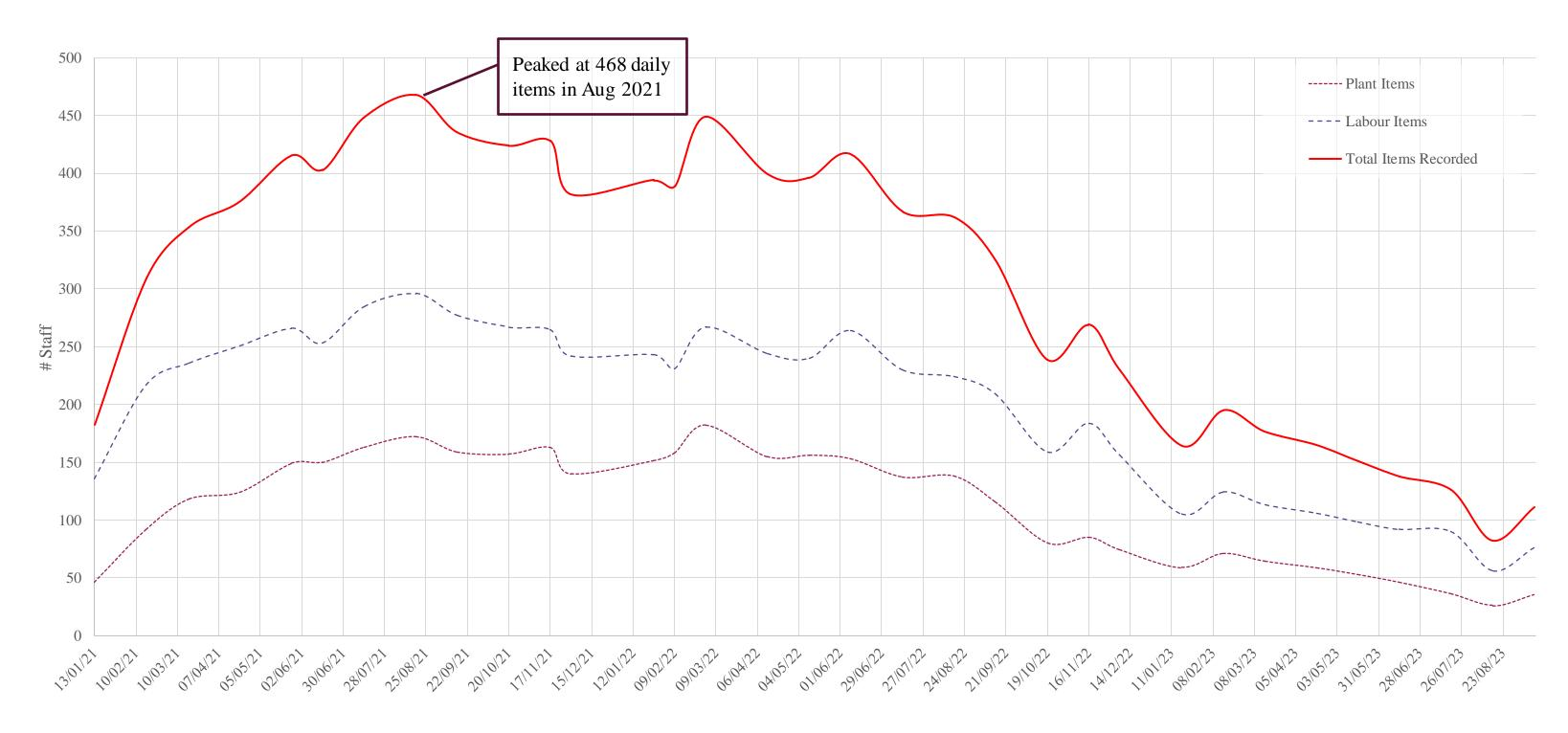








Plant and Labour Summary



Note:

Labour **i**ncludes operatives and foremen but not engineers & admin staff. Plant does not include hand operated equipment

Bonneagar Iompair Éireann





Innovative Solution to Record Keeping

"Geopal- Tablet App"

- Easy to use Tablet Interface
- Live Record Keeping
- > All Programme Codes are Preloaded
- Labour & Plant from Dropdown List
- > All records are Geolocated
- Uploaded to CCC Dashboard




žΞ

Jobs







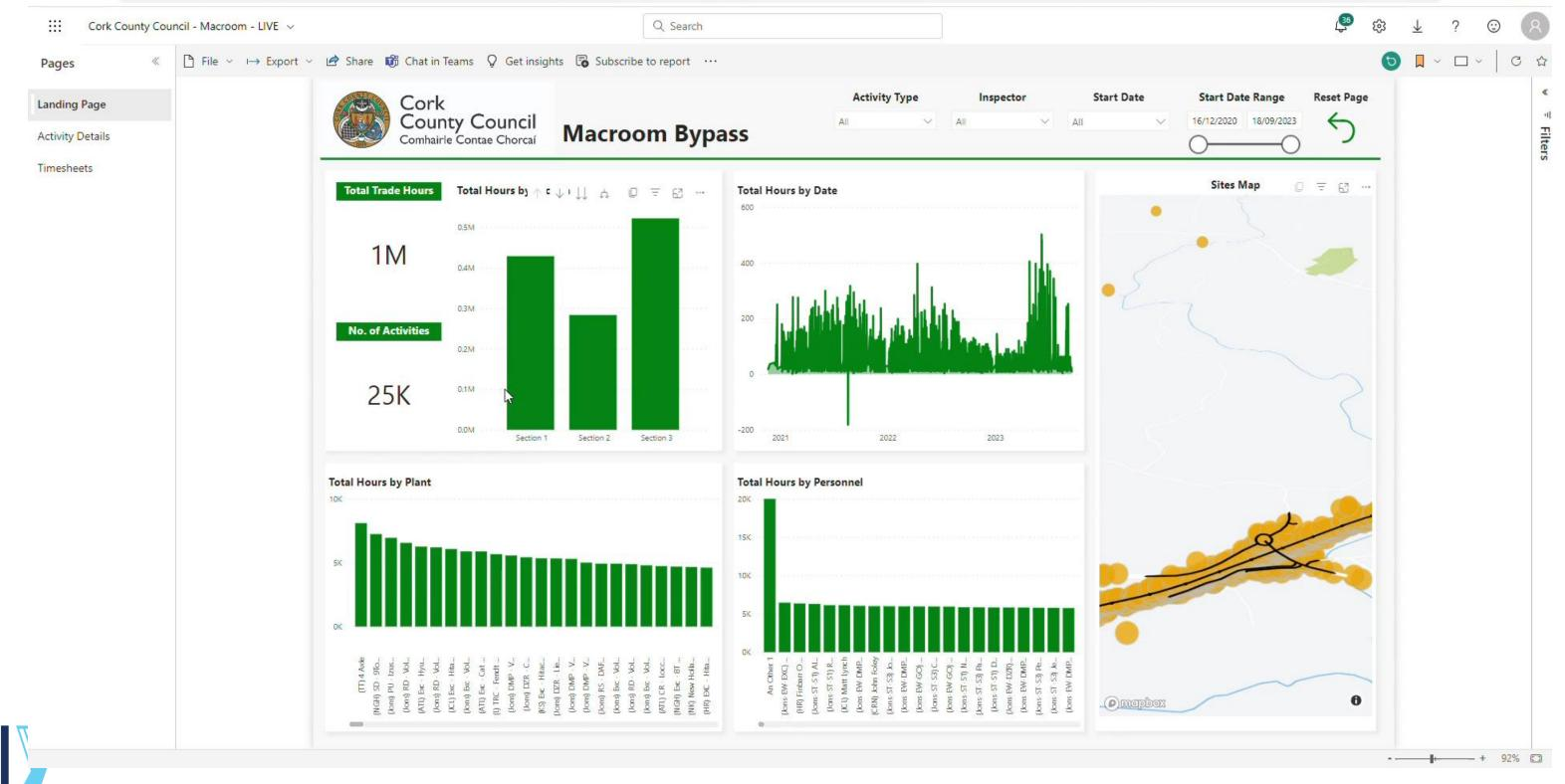






N22 Employers Representative Admin (ver: 2.22.044

Innovative Solution to Record Keeping "Geopal- PowerBI Dashboard"









N22 Carbon Benchmarking

September 2023

AECOM

















- 1. Background and purpose of study
- 2. Methodology
- 3. Key findings
- 4. Application to road infrastructure

Aim: To present the findings of the N22 carbon benchmarking analysis and discuss the application of this in carbon management for future road infrastructure projects.





Background, Purpose & Scope of Study















Background, Purpose & Scope of Study

Background:

AECOM worked with the N22 Project Team and Transport Infrastructure Ireland (TII) in the development of a series of carbon benchmarks for TII road projects, with the use of the TII Carbon Tool.

Purpose & Scope

Using As-Built data from the N22 project, the purpose of the study was to quantify the emissions for a range of road structures and develop a series of carbon benchmarks for these structures.

The benchmarks will enable TII to:

- At a strategic level, plan against anticipated sectoral carbon budgets.
- At a project level, provide high level carbon estimates at early design stages (e.g., optioneering); and
- Provide a benchmark against which to compare/validate the carbon performance of other Ireland road schemes when practitioners are using the TII Carbon Tool.







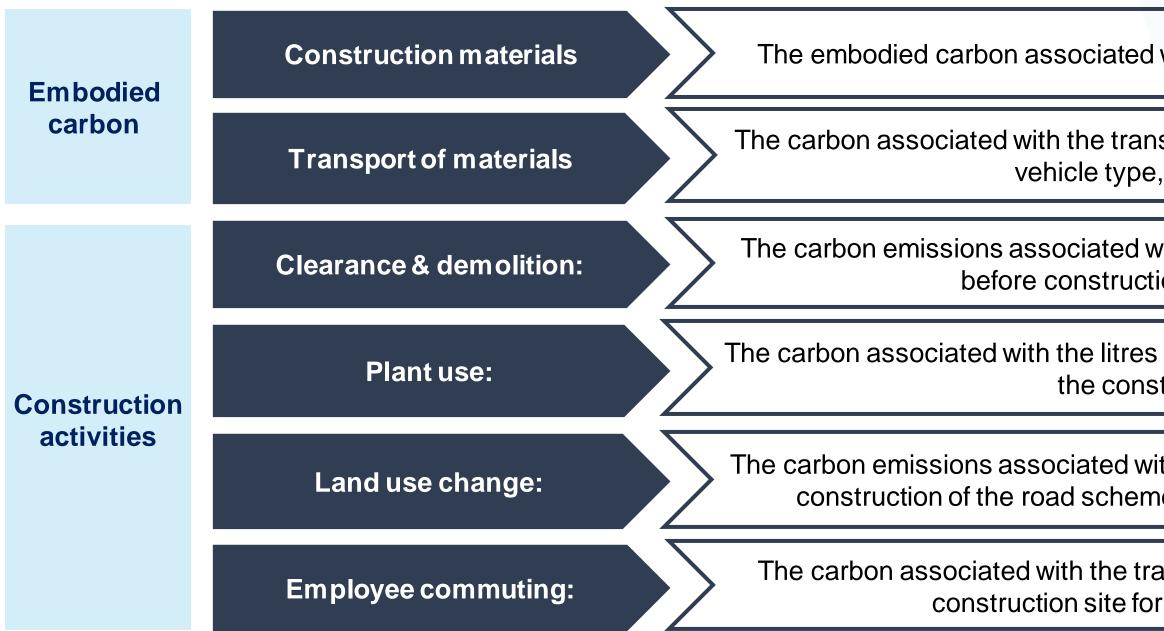


Methodology



Overview

The elements of the N22 scheme considered within the development of the carbon benchmarks include the following:





The embodied carbon associated with the construction material quantities.

The carbon associated with the transport of construction materials to the site by vehicle type, i.e. HGV, LGV etc.

The carbon emissions associated with the clearance and demolition activities before construction of the road scheme.

The carbon associated with the litres of fuel used by plant and equipment during the construction phase.

The carbon emissions associated with the land use change associated with the construction of the road scheme, i.e. the loss of forest, peatland etc.

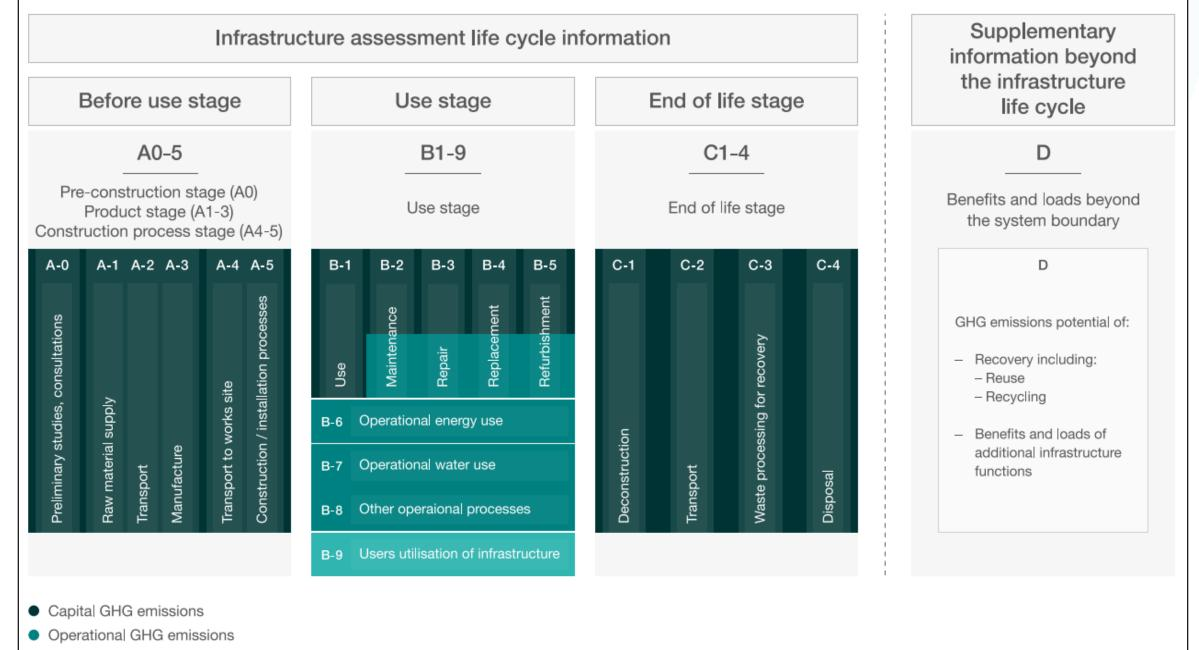
The carbon associated with the transport of site operatives to and from the construction site for different transport types.

Overview

The development of the carbon benchmarks has been conducted in accordance with the PAS 2080: 2023 **Carbon Management in Buildings & Infrastructure** standard, meaning the analysis of carbon was done so using specified life cycle stages.

The scope of the benchmarking study has been limited to the 'Before Use' stage A0-A5.

Road user emissions are not included in the scope of this assessment.



- User GHG emissions



Approach to benchmarking

For what road components did we develop carbon benchmarks?

Through consultation with TII and the N22 Project Team, carbon benchmarks were developed for the following road structures:

- Accommodation Overbridge 1.
- Combined Accommodation Underbridges 2.
- 3. Junction Underbridges
- **River Bridges** 4.
- Accommodation Underbridges 5.
- 6. Overbridges
- **Combined Underbridge** 7.
- Underbridges 8.
- Pedestrian Underpass 9.
- Culverts 10.
- 11. Junctions
- 12. Side Roads
- 13. Mainline

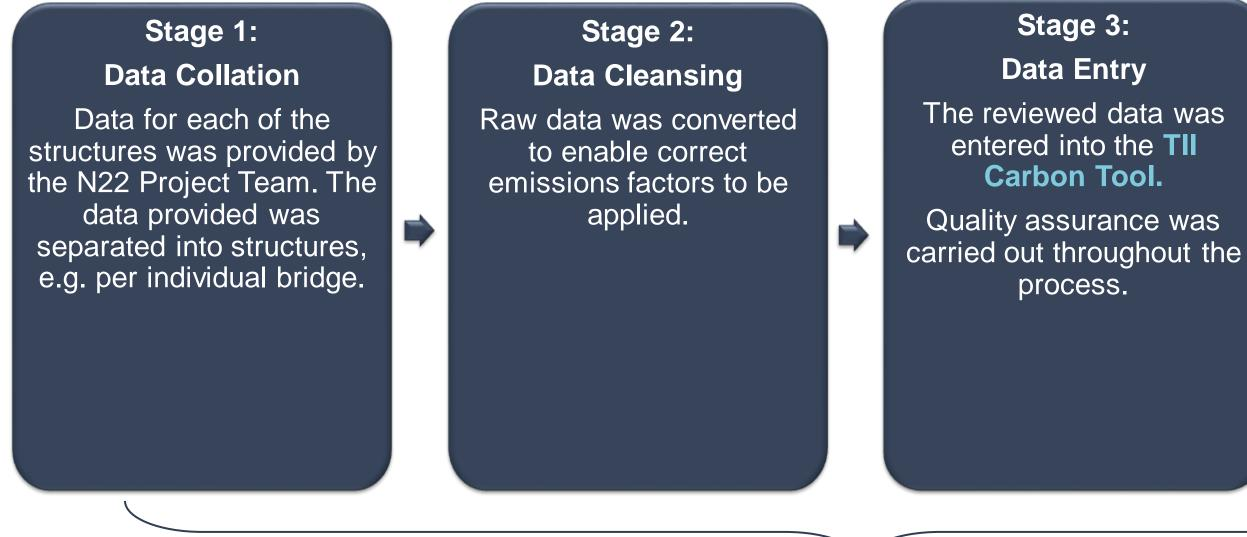


Carbon benchmark represented an average volume of carbon in a specific type of structure.

Where possible, the benchmark was averaged from *four* examples of the same type of structure.

Methodology

The following approach was used to develop a series of carbon benchmarks for the N22 Baile Bhuirne to Macroom Road Development:



Collaboration with TII and N22 Project Team occurred throughout



Stage 4: Data Analysis

The data was aggregated and analysed to attain:

a carbon benchmark or • average volume of carbon per type of structure.

a carbon benchmark \bullet per unit of that structure i.e., carbon per square meter of bridge etc.

Assumptions and Limitations

- Underpinning the analysis were a series of assumptions made by AECOM and the N22 Project Team.
- This included assumptions regarding unit conversion, transport mode, material quantities, or design specifications and industry standards.
- In all cases of assumption use, details have been recorded to ensure transparency in the carbon benchmarks developed.

Employee Commuting:

Site teams recorded the transport modes and distances travelled by site operatives on a given day, and averaged this over the course of 1 week, to produce an average km/ operative/ day.

E.g., 8.33% carpool, 50% travel by car (25% by small car, and 25% by large car) and 45% travel by van. The remaining 5% travel by bike.

Emissions Factors:

Where construction materials have been used that do not have an exact emissions factor, expertise and project experience has been used to determine a suitable alternative emissions factor to apply to the material within the TII Carbon Tool.



Key Findings





Summary of Findings

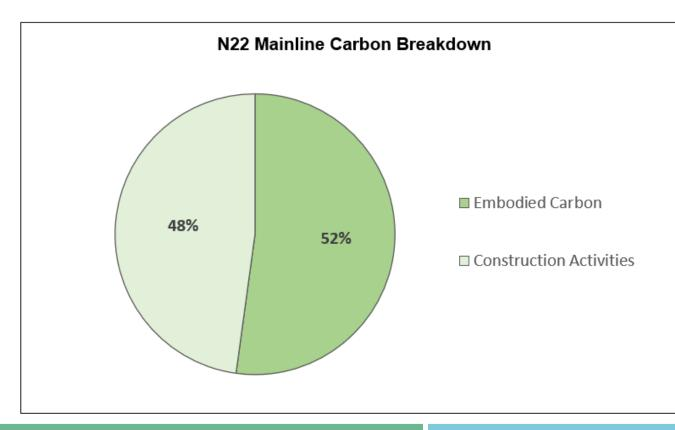
Mainline summary

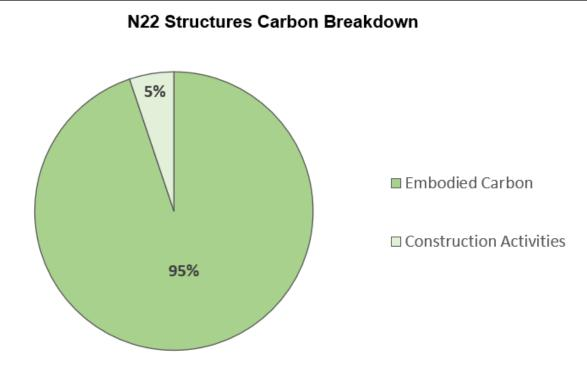
Type 2 Dual Carriageway (22.2 km)

Mainline (incl. side roads & junctions)	Total Carbon (tCO₂e)	% Footprint
Embodied Carbon	34,781	52%
Construction Activities	31,868	48%
Mainline total carbon	66,649	
Carbon Benchmark per km	3,002	
Carbon Benchmark per km per lane	751	

Structures summary: Type 2 Dual Carriageway (22.2 km)

Structures (bridges & culverts)	Total Carbon (tCO₂e)	% Footprint
Embodied Carbon	46,592	95%
Construction Activities	2,537	5%
Structures benchmarked - Total carbon	49,129	



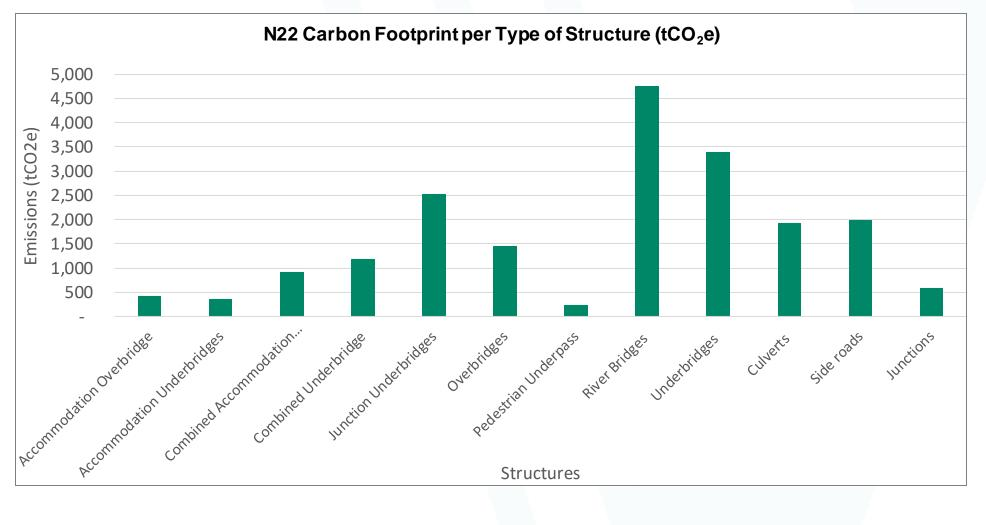




Carbon Benchmarks

Carbon benchmark per Type of Structure

Structure Type	No. of structures	Total Carbon	Average Carbon per Structure Type (tCO ₂ e)	Average Carbon per unit (tCO ₂ e)	Unit
Accommodation Overbridge	1	408	408	0.55	m²
Accommodation Underbridges	4	1,383	346	2.53	m²
Combined Accommodation Underbridges	3	2,740	913	4.52	m²
Combined Underbridge	2	2,341	1,170	3.86	m²
Junction Underbridges	2	5,016	2,508	6.78	m²
Overbridges	4	5,752	1,438	3.06	m²
Pedestrian Underpass	2	443	221	2.70	m
River Bridges	4	18,989	4,747	3.20	m²
Underbridges	3	10,135	3,378	4.20	m²
Culverts	1	1,923	1,923	2.10	m
Side roads	1	1,981	1,981	0.53	m
Junctions	5	2,882	576	0.61	m



The carbon results for the structures have been separated into useable benchmarks, as follows: Total Carbon (tCO₂e) per each individual structure, i.e. S28A Accommodation Underbridge, ٠ Total Carbon (tCO₂e) per each Structure category, i.e. Accommodation Underbridge, ٠

- calculated by taking an average of the 4 Accommodation Underbridge structures.
- Total Carbon (tCO₂e) **per unit**, i.e. per square meter of Accommodation Underbridge, per km • of Side Roads, etc.



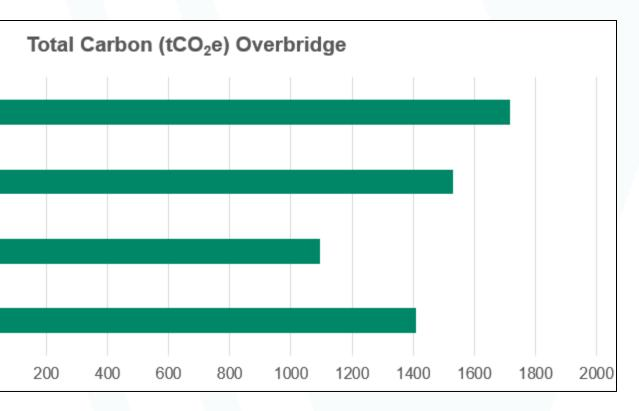
Carbon Benchmarks

Overbridge example:

As an example, the carbon benchmarking associated with **four Overbridges** are presented.

Structure name	Bridge deck area (m²)	Carbon per Structure (tCO ₂ e)	Carbon per m² (tCO₂e)	S20 - Clonfadda Overbridge S05 - Killeen Overbridge
S05 - Killeen Overbridge	423	1410	3.33	
S20 - Clonfadda Overbridge	361	1097	3.04	
S22 Kilnagurteen Overbridge	484	1530	3.16	Worker Travel (A5)
S24-24A Coolyhane Overbridge	632	1716	2.71	Plant Use (A5)
Total Carbon (tCO ₂ e)		5752		Material Transport (A4) Materials (A1-3)
Carbon Benchmark per structu	re	1438		0
Carbon Benchmark per m ² of O	В		3.06	S24-24A Cool S20 - Clonfad

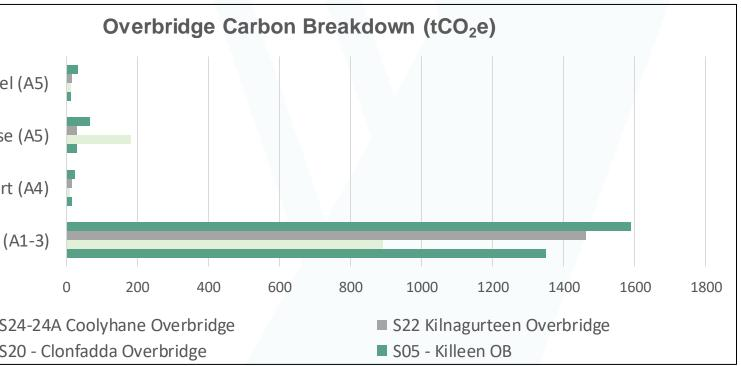




S24-24A Coolyhane Overbridge

S22 Kilnagurteen Overbridge

0



Application to Road Infrastructure



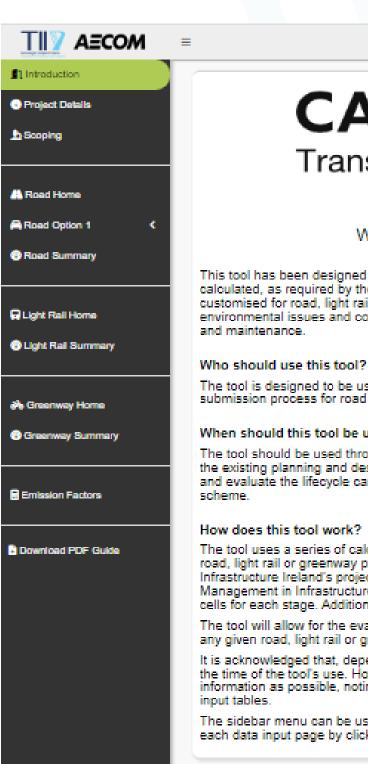


Application to Road Infrastructure

The results of this carbon benchmarking analysis can be incorporated in TII's Carbon Tool to:

- Allow for a more accurate early estimate of carbon for road projects.
- Allow for the early identification of carbon hotspots and therefore the best places for mitigation.
- Allow for comparative analysis of detailed design against the carbon benchmarks.
- Allow for the management of carbon budgets in the transport sector.

Would not have been possible without the collaboration with the N22 Project Team and the **comprehensive As-Built dataset** they were able to share.







Load Data

Save Data

CARBON TOOL **Transport Infrastructure Ireland**

Welcome to the TII Carbon Assessment Tool.

This tool has been designed to allow for the carbon footprint of road, light rail and greenway projects to be calculated, as required by the revised Environmental Impact Assessment (EIA) Directive 2014/52/EU. The tool is customised for road, light rail and greenway projects in Ireland and will also help to facilitate the integration of environmental issues and considerations into transport infrastructure planning, design, construction, operation

The tool is designed to be used by contractors and consultants as part of activities leading up to the design and submission process for road and light rail projects.

When should this tool be used?

The tool should be used throughout the project phases from design to operation. It is designed to integrate with the existing planning and design cycle. The outputs from the tool allow TII and scheme designers to compare and evaluate the lifecycle carbon impacts of multiple design options for any given road, light rail or greenway

The tool uses a series of calculations, emission factors and assumptions to calculate a carbon footprint for a road, light rail or greenway project. The carbon footprint calculation is broken down according to Transport Infrastructure Ireland's project phases for road, light rail and greenway projects, as well as PAS 2080 (Carbon Management in Infrastructure). The user should enter data available on the scheme into the relevant data entry cells for each stage. Additional road, rail and greenway options can be added in the Scoping menu item

The tool will allow for the evaluation and comparison of the lifecycle carbon impacts of multiple design options for any given road, light rail or greenway scheme.

It is acknowledged that, dependent upon the stage and maturity of the project, data availability may be limited at the time of the tool's use. However, users are encouraged to complete each stage of the tool with as much information as possible, noting any assumptions or limitations in the 'Comments/Notes/Assumptions' of the data

The sidebar menu can be used to navigate through the tool. Further guidance on use of the tool can be found on each data input page by clicking the 'Toggle Guidance Notes' button.