

## ITS STRATEGY

& IMPLEMENTATION PLAN

**David Laoide-Kemp – Senior Engineer (ITS)** 






## Intelligent Transport Systems

- Defined as 'the integration of information and communication technologies with transport infrastructure, vehicles and users'
- ITS enables TII to manage its network more efficiently, in greater safety & more sustainably
- Increasingly essential to achieving the objectives of the Roads Act Section 17.... 'to secure the provision of a safe & efficient network of national roads'



Intelligent **Transport Systems** 

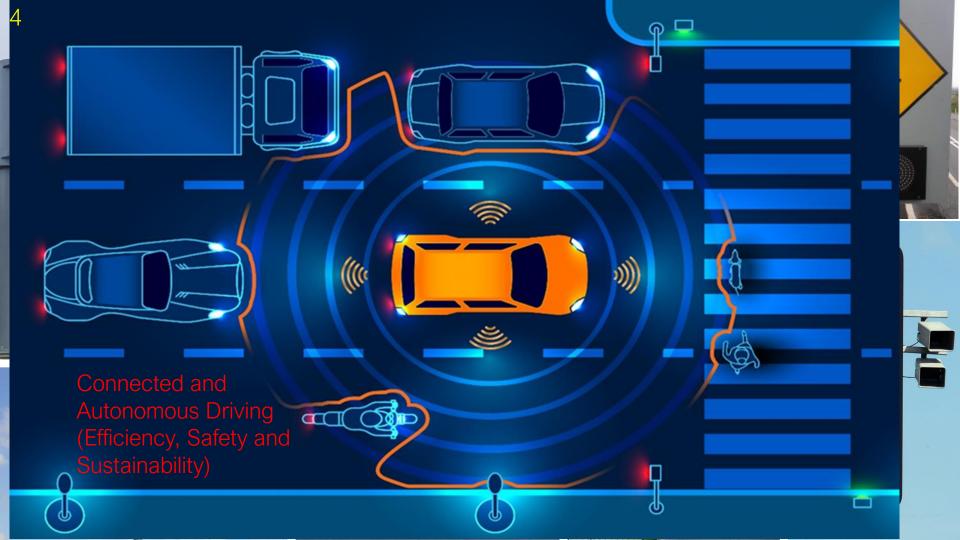








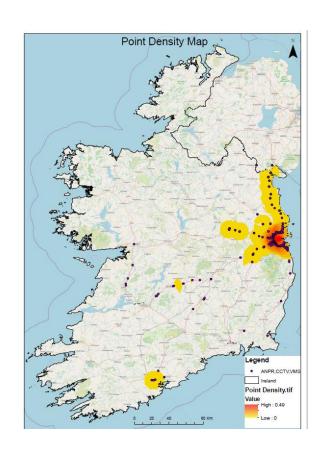


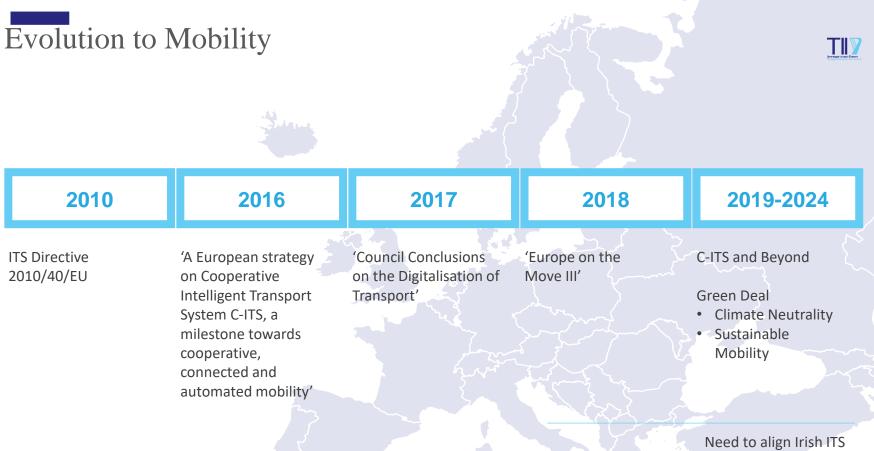


## Current ANPR/CCTV/VMS Density

# Deployed through various projects 2005 to 2020

- Majority of ITS deployment is based around Greater Dublin Area
- Some deployment of VMS/ANPR exist beyond GDA, but these are sparse in comparison

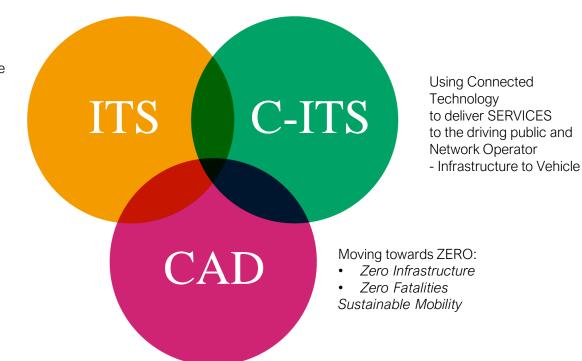




Need to align Irish ITS ambitions/requirements with EU

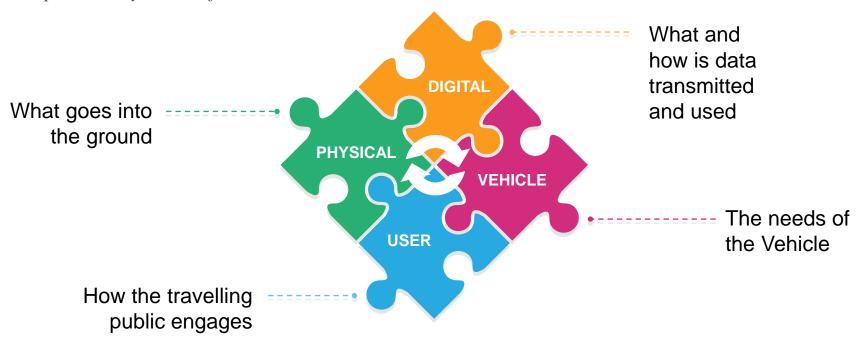
#### A Connected Ecosystem

Using roadside equipment to manage the Network

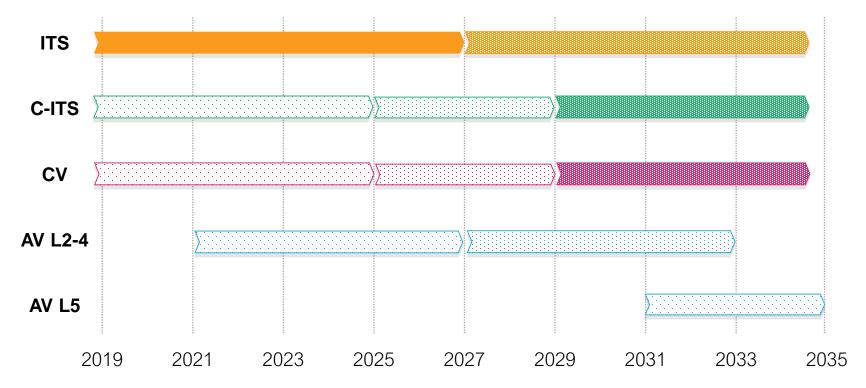


#### ITS/C-ITS/CAD:

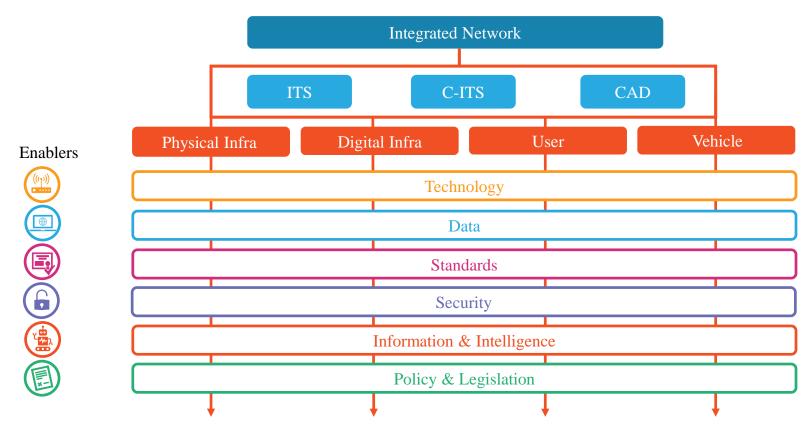
Complementary Areas of Focus:



## **Technology Timelines**



### Cross Cutting Enablers



#### ITS Levels of Service

Service Level 1

Inform

- VMS
- Website
- Apps

Service Level 2

Inform and Monitor

- Loops
- ANPR
- CCTV
- VMS
- Website
- Apps

Service Level 3

Inform, Monitor and Control

- Variable Speed Limits
- Lane Control
- Loops
- ANPR
- CCTV
- VMS
- Website
- Apps

Safety and Efficiency

**Base Level:** Weather Stations / Counters / School Warning Signs / etc.

#### ITS – Current Deployment – 2005 to 2020

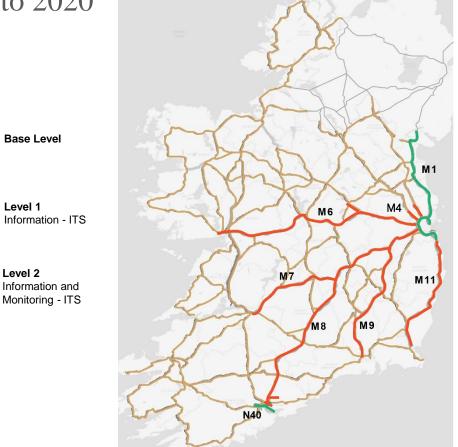
Base Level

Level 1

Level 2

Information and Monitoring - ITS

- Base Level Nationwide
- Level 1 VMS -Strategic locations - MIU
- Level 2 VMS and ANPR/ CCTV/ Traffic Loops – M1 and M50



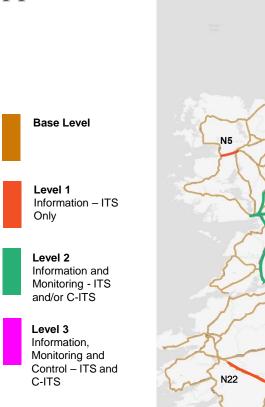
#### ITS/C-ITS/CAD – An Overall Approach

#### A layered approach:

- Co-ordinated approach co-location of ITS and C-ITS infrastructure
- Integrate emerging and proven technologies to ensure transition from ITS to C-ITS/CAD is managed
- Significant Physical and Digital Investment required

#### **Technology enabled:**

- 1. Real time monitoring.
- 2. Quick responses to incidents. Optimise traffic flows/speeds where appropriate
- Reduce event/ weather incidents with targeted advice or controls
- Long term roadmap trending towards reduced roadside infrastructure as C-ITS/CAD is becomes more prevalent



M1

M11

M3

M9

N25

M6

M 17

M18

#### ITS/C-ITS/CAD – An Overall Approach

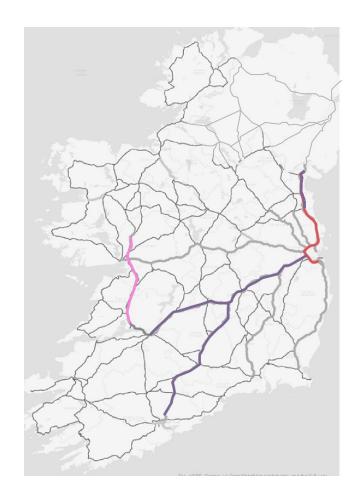
#### Pilot Projects:

- CAD Pilot (Jaguar Land Rover)
  M18 DoT approval required
- C-ITS Pilot (2019 to 2023) –
  M50, M1, M7 and M8 (NB JLR stakeholder)

#### Technology enabled:

- ITS 5G (favoured by EU)
- CV2X (favoured by US/ Asia)





## Implementation Plan – Programme – 2021-2025

	Actions					V
	VMS/CCTV/ANPR/Weather Detection Delivery Plans	2021	2022	2023	2024	2025
1.00 Works Document						
1.10	Phase A 25 Strategic + 1 Tactical VMS, 30 ANPR, 12 CCTV					
1.20	Phase B 27 Strategic + 5 Tactical VMS, 42 ANPR 14 CCTV					
1.20	Phase C 20 Strategic + 1 Tactical, VMS, 34 ANPR, 10 CCTV					
1.30	Phase D 18 Strategic + 0 Tactical VMS, 28 ANR 8 CCTV					
1.40	Phase E 9 Strategic + 2 Tactical VMS, 22 ANPR, 11 CCTV					
	Digital Implementation					
1.10	Package 1 Data Insight and Analysis Strategy					
1.20	Package 2 Security and Engagement Strategy					

#### **Conclusion**

- Existing Deployment (2005-2020) GDA focused
- MIU Deployment (2020-2025)
  - Complete beyond GDA
  - Investment planned over 5 years
- C-ITS preparation (2019-2024)
  - €10m C-ITS Pilot secured funding (50% EU)
  - C-ITS Deployment (2023-25) (Fibre dependent)
- Sets up CAD live data preparation (2025+)