## Road Al

Computer vision enabled highway data collection

Vaisala and Louth County Council

Henry Brocklehurst and Declan Mac Mahon







## Collect video through the RoadAl app

- Deploy in any existing vehicle
- User friendly
- Flexibility and control



### Vaisala Road AI – Service Architecture




#### DATA COLLECTION

#### DATA PROCESSING

#### DATA MANAGEMENT







- Video Recording with RoadAl smartphone application


- Cloud based data storage
- Processing through machine-learning software



- Web based user interface
- Data transfer to other graph-based system (Excel/CSV file, GIS, HMDIF)



#### What is Computer Vision? 2014 – Early phase development

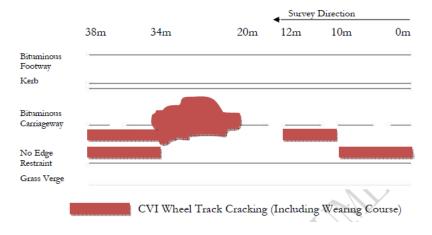




### **Previous process**










## **Dynamic Digital Twin**



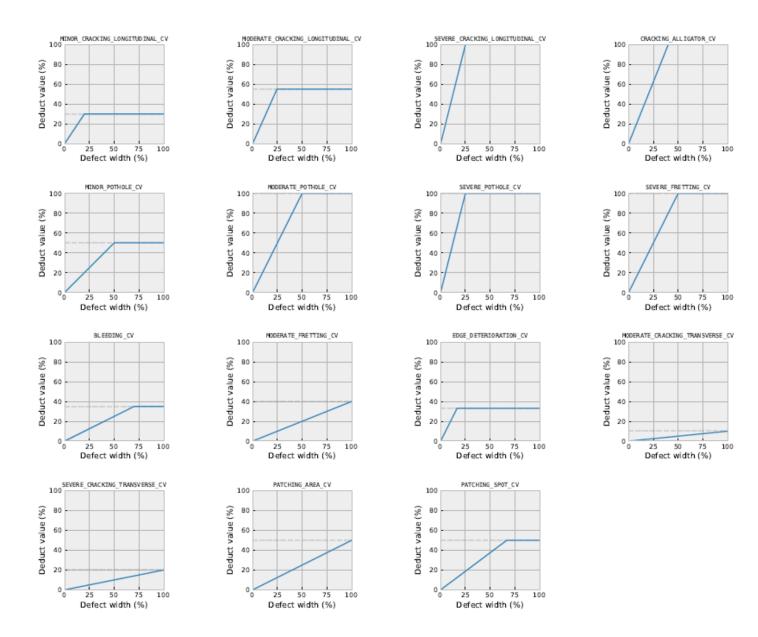
#### Pavement defects and appropriate maintenance strategies:

- Longitudinal cracking
- Transverse cracking
- Alligator cracking
- Wheel track cracking
- Fretting
- Binder bleeding
- Edge deterioration

- Potholes
- Settlement
- Subsidence
- Rutting
- Patching
- Sealing
- High Friction Surfaces



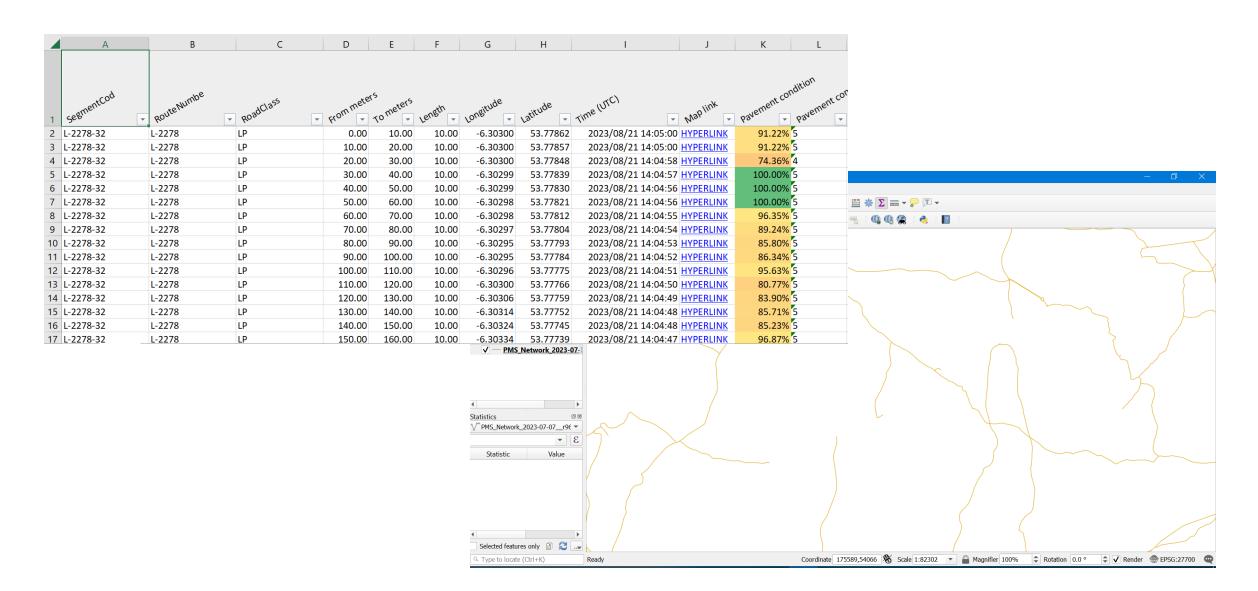
Customisable condition scoring

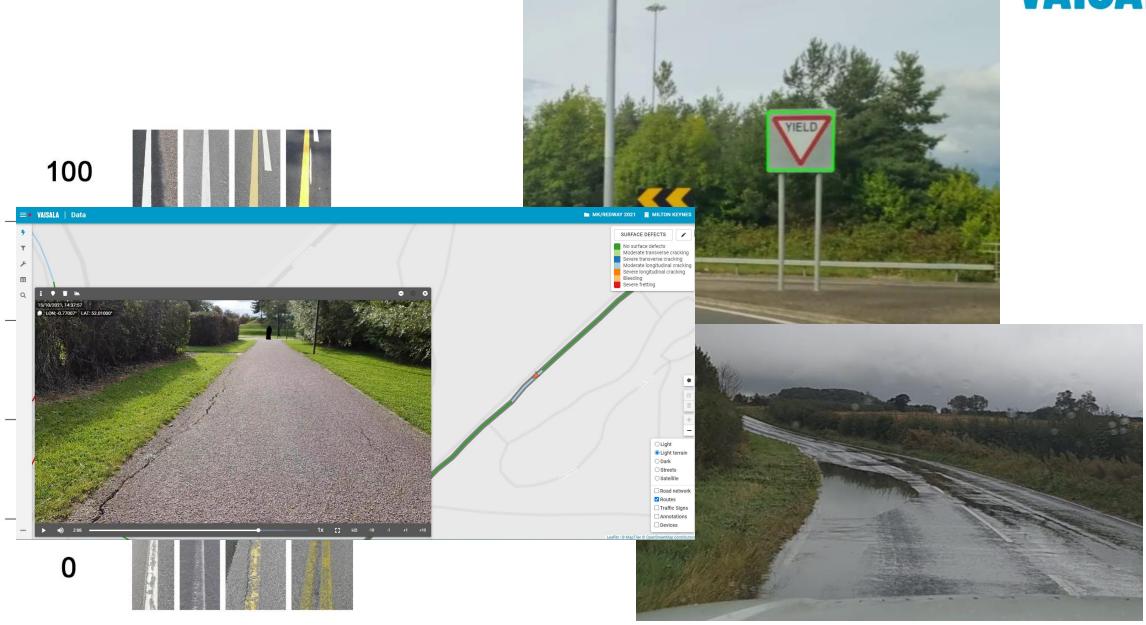






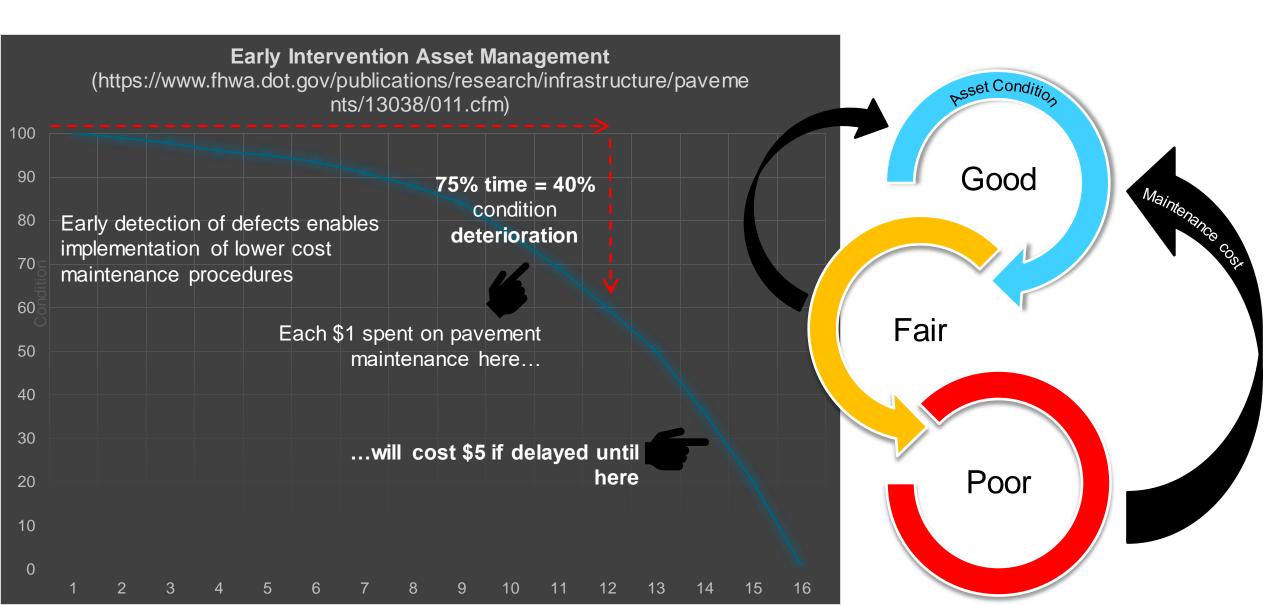
### **Versatile Reporting**







### **Early Intervention Asset Management**





- Objective
- Transparent
- Reactive maintenance
- Planned maintenance
- Asset inventory management



Henry Brocklehurst
Sales Manager – Road Asset Management
henry.brocklehurst@vaisala.com
+44 7769 907925